


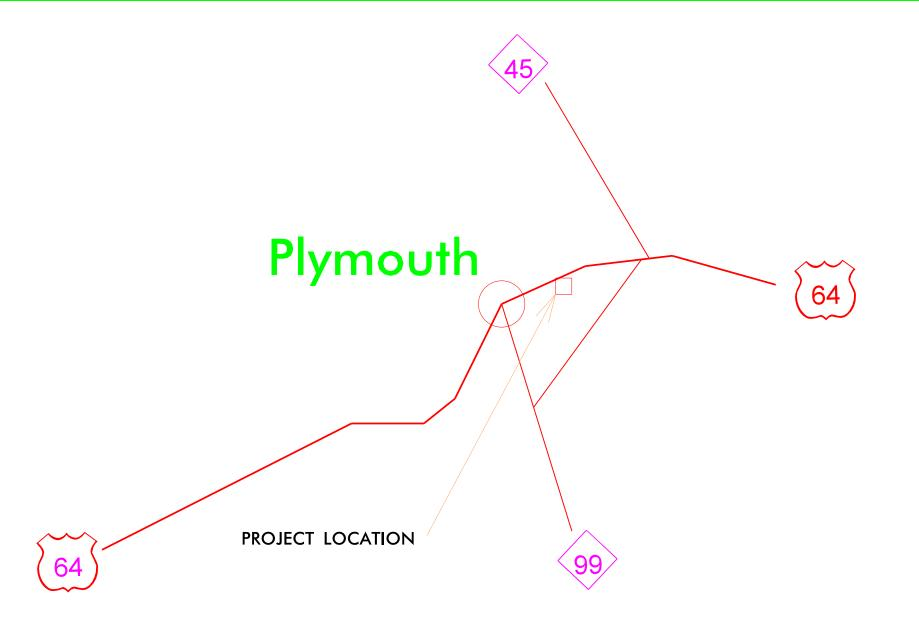
HIGHWAY LANDSCAPE DEVELOPMENT PROJECT



	_	RA Landscape		1
<u> </u>	FED. PROJ. #	DESCRIPTION		DIVISION
*	_	3701.3.22	L1.0	5
	T.I.P. #	STATE PROJECT W.B.S. #	SHEET #	SHEET # TOTAL

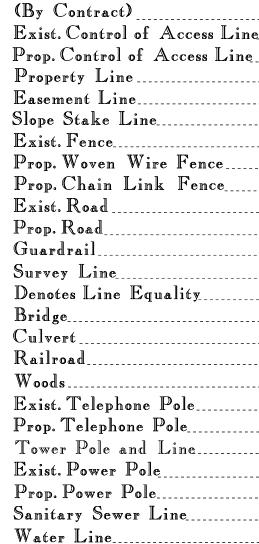
CONVENTIONAL SYMBOLS





Summary of Landscape Quantities

Des	Sec Qty.	Unit	Key	Botanical Name Common Name Size Caliper Furnish A.S.N.S. Remarks
L	1670 51	ea	AK	Abelia 'Kaleidoscope' Kaleidoscope Abelia, 15-18", #3 cont., 4.2.2, as shown
L	1670 2	ea	AP	Acer palmatum 'Viridis' Viridis Japanese Maple, 3-4', #10 cont. min., 1.2.4 as shown
L	1670 2	ea	CJ	Camelia sasanqua 'ShiShi Gashira' ShiShi Camelia, 24-30", # 3 cont., 4.2.5, as shown
L	1670 38	ea	EP	Echinacea purpurea 'Magnus' Purple Coneflower, #1 cont., 12.3, 18" O.C.
L	1670 21	ea	HB	Hosta 'Patriot' Patriot Hosta, #1 cont., 12.2.4, 2' O.C.
L	1670 483	ea	HD	Hemerocallis 'Pardon Me' Pardon Me Daylily, 3 fan, #1 cont., 12.2.3, 2' O.C.
L	1670 86	ea	LM	Liriope muscarii 'Big Blue'Big Blue Liriope, #1 cont., 12.5, as shown
L	1670 11	ea	LT	Lagerstroemia 'Tuscarora' Tuscarora Crape Myrtle, 7-8', B&B, 1.3.2.2.2, as shown
L	1670 2	ea	MS	Magnolia stellata 'Royal Star' Royal Star Magnolia , 5-6', B&B, 1.3.1.3, as shown
L	1670 2	ea	NO	Nerium oleander 'Hardy Pink' Hardy Pink Oleander, 3-4' , #7 Cont., 4.2.5., as shown
L	1670 26	ea	RG	Rudbeckia 'Goldstrum' Black-eyed Susan, #1 cont., 12.3, 18" O.C.
L	1670 6	ea	RR	Rosa x 'Knock-out' Radtkopink Knock Out Pink Rose, 18-24", #3 cont., 5.2, as shown
L	1670 43	ea	IC	llex cornuta 'Carissa' Carissa Holly, 18-24", #3 cont., 4.2.2, as shown
L	1670 9	ea	SG	Spiraea japonica 'Goldmound' Goldmound Spiraea, 12-15", #3 cont., 2.2.3, as shown
L	1670 25	ea	SH	Sporobolus heterolepsis Prairie Dropseed, #1 cont., 12.4, as shown
L	1670 24	ea	SS	Schizachyrium scopariumLittle Bluestem, #1 cont., 12.4, as shown
L	1670 3	ea	TD	Taxodium distichum Bald Cypress, 8-10', min. 1 1/2", B&B, 1.2.1, as shown
L	1670 2597	SY		Centipede Sodding Centipede Sodding, as shown
L	1670 4.5	TON		River Rock
L	1670 667	LF		Landscape Metal Edging
	1670 100	CY		Mulch for Planting
2731	1670 20	MG		Water for Planting
1	1670 700	SY		Post emergence Herbicidal Treatment
_	1010 100	O 1		r out officigoriae frontingati froatment



Gas Line

Picnic Shelter
Regeneration...
Reforestation...

County Line.

(By Others)

City or Town Line.

Exist. Right of Way Line Marker Prop. Right of Way Line Marker

Prop Right of Way Line Marker

INDEX OF L SHEETS:

L 1.0 ... TITLE, DESCRIPTION, LOCATION

L 2.0 ... REMOVALS PLAN

L 3.0 ... LANDSCAPE PLAN


L 4.0 ... LANDSCAPE PLAN DETAILS

L 5.0 ... PLANTING DETAILS

PREPARED BY: DLW DATE: 07/2013

REVISIONS

DATE	DESCRIPTION	
2/2014	BK	



STATE OF NORTH CAROLINA DEPARTMENT OF TRANSPORTATION

.OCATION:	US 64 Rest Area Plymouth	re
YPE of WORK:	Rest Area Landscape Renovation	
COUNTY:	Washington County	

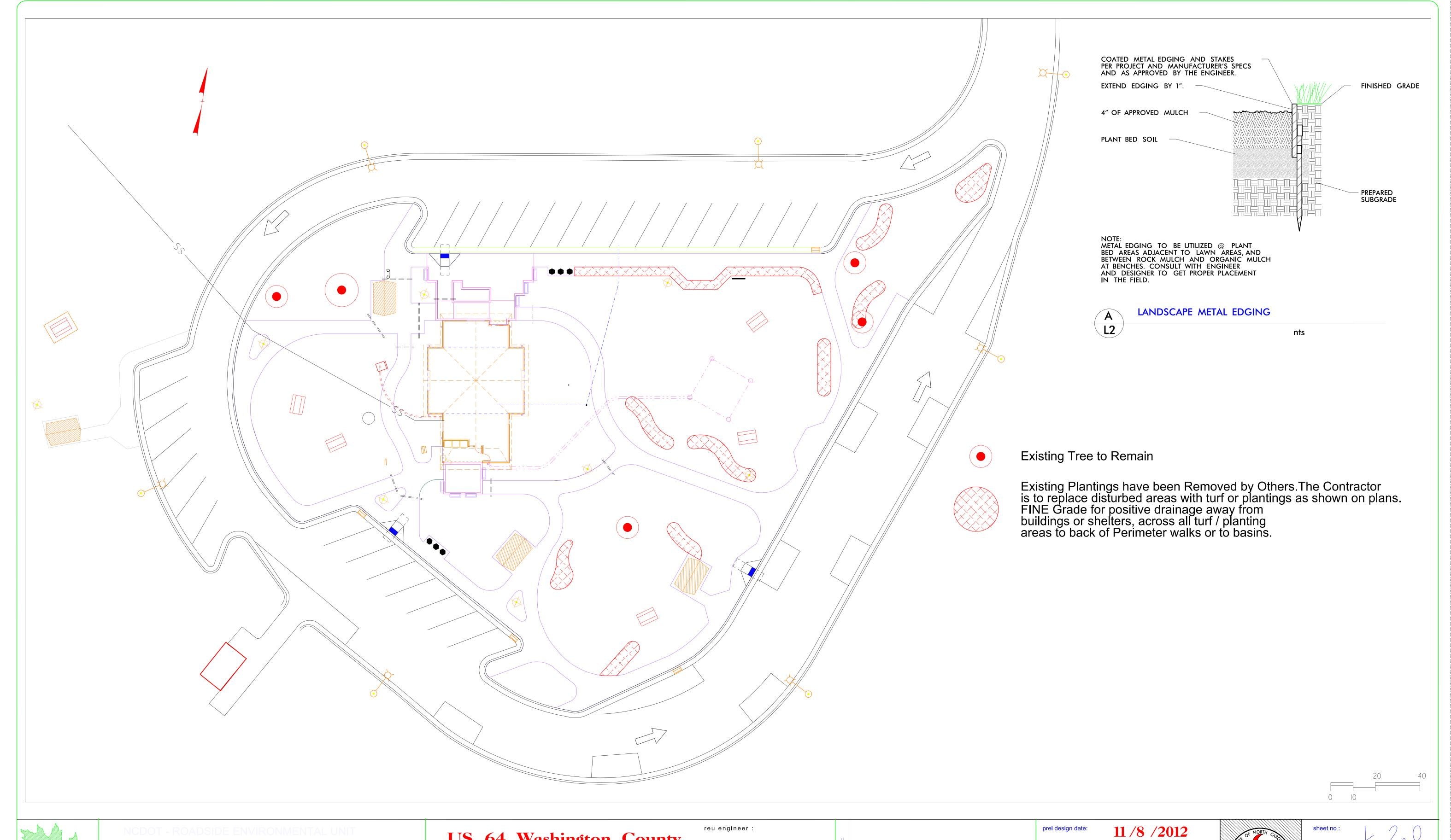
2004 American Standard for Nursery Stock

2012 NCDOT STANDARD SPECIFICATIONS

PREPARED IN THE OFFICE OF:

NCDOT BOADSIDE ENVIRONMENTAL LINIT

NCDOT- ROADSIDE ENVIRONMENTAL UNIT LANDSCAPE DESIGN & DEVELOPMENT SECTION 1557 MAIL SERVICE CENTER RALEIGH NC 27699 919-707-2920





LANDSCAPE DESIGN & DEVELOPMENT


1557 MAIL SERVICE CENTER, RALEIGH, NC 27699-1557 PH: 919-707-2920 FAX: 919-715-2554

http://www.ncdot.org/doh/operations/dp chief eng/roadside/

US 64 Washington County Rest Area Renovation

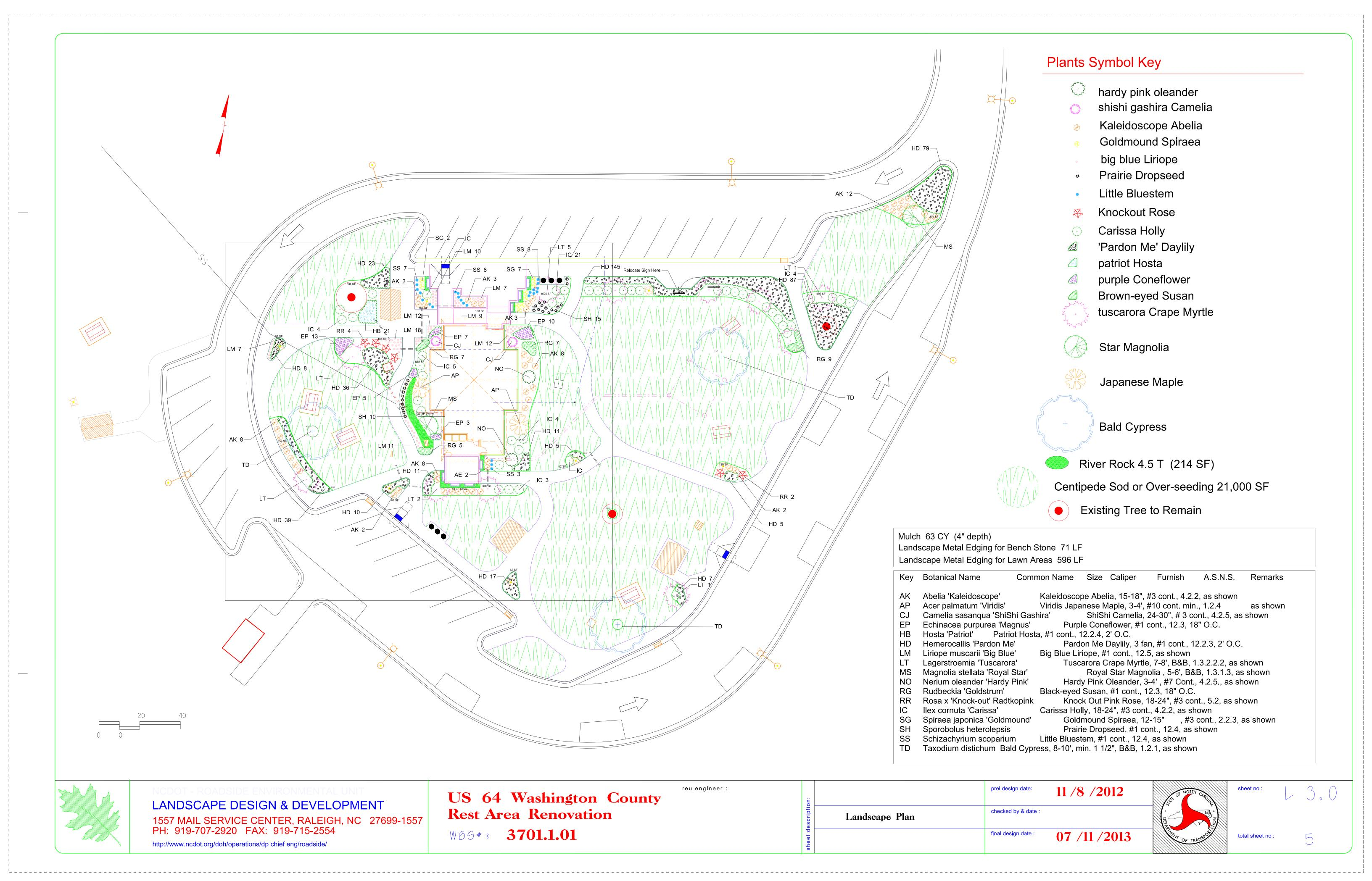
WB6#: **3701.1.01**

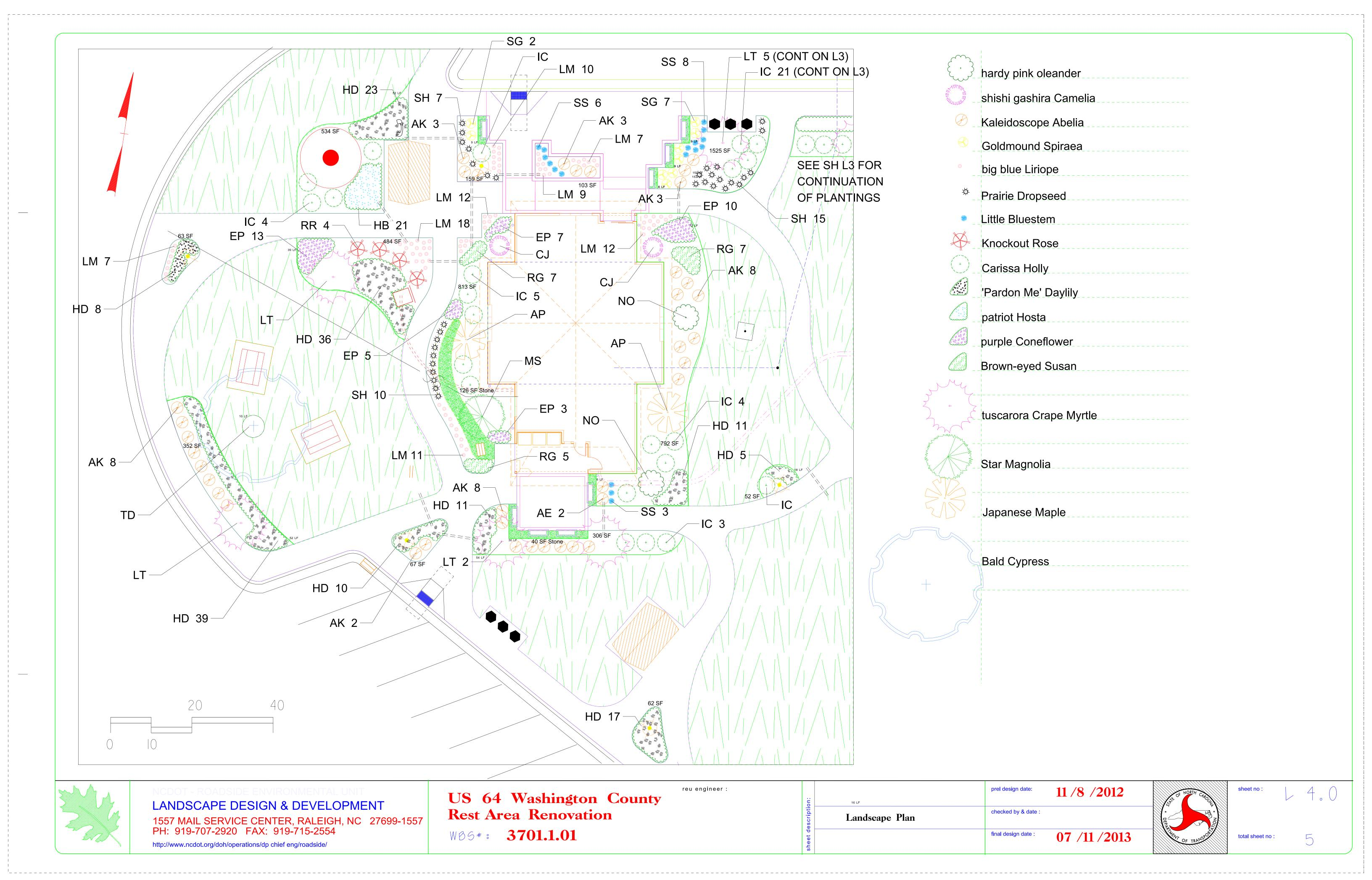
on:		prel design date:	11/8/2012
riptio		checked by & date :	
esc	Removal Plan		
eet d		final design date :	7 /11 /2013

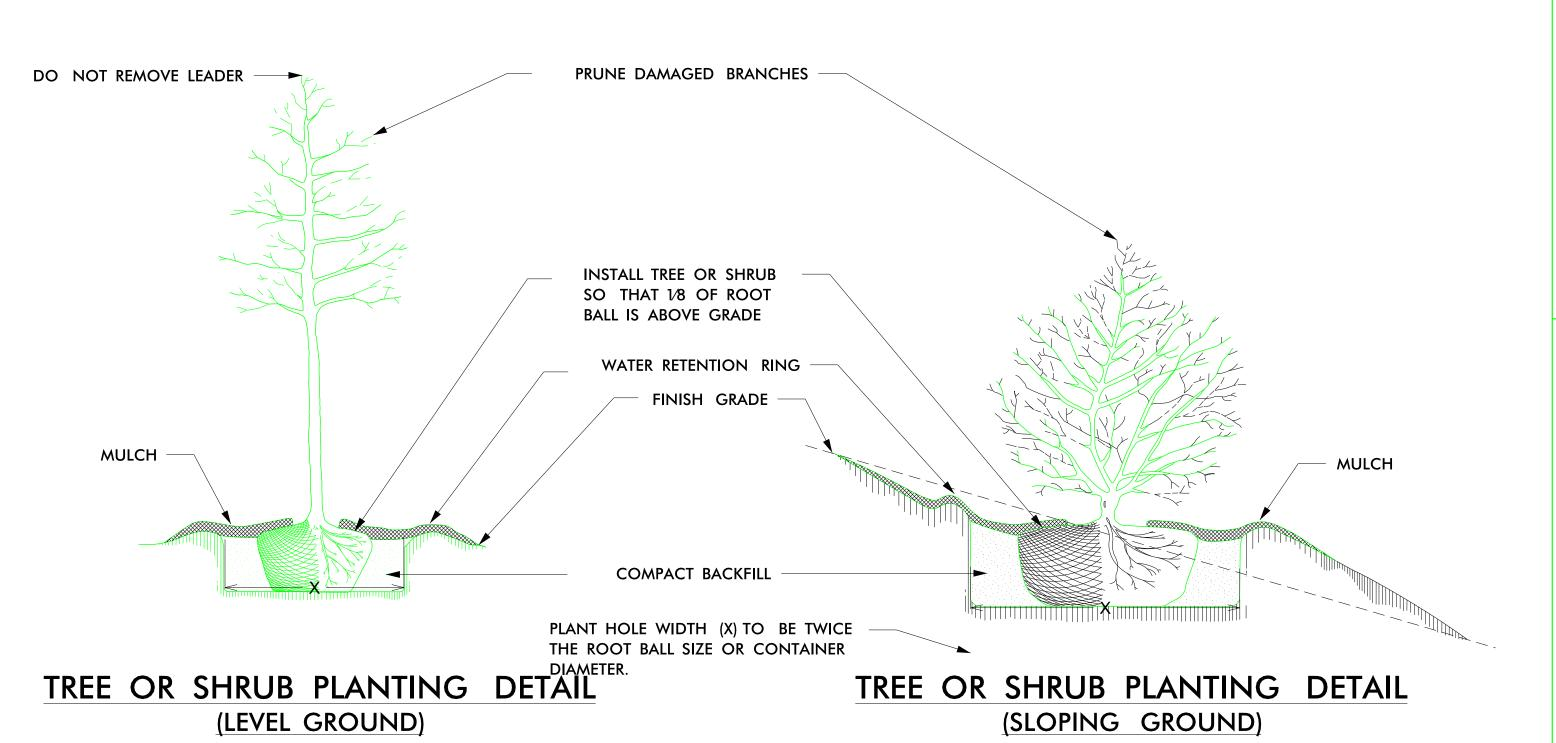


no: 2 o

total sheet no :

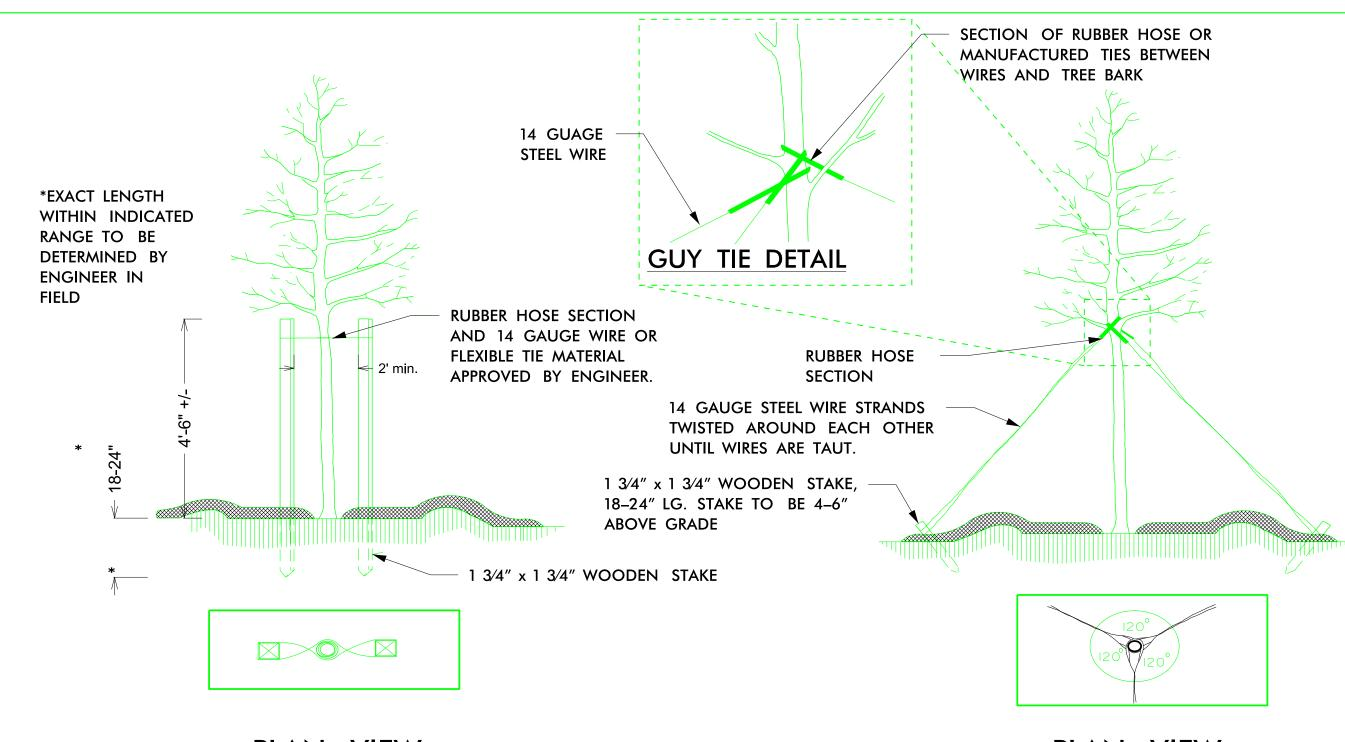






4" MULCH NOTE: PLANTS MAY BE INSTALLED BEFORE OR AFTER MULCHING OPERATION FINISH GRADE BEFORE PLANTING, SCARIFY SOIL TO A MIN. DEPTH OF 6" OR 2" DEEPER THAN CONTAINER SIZE, WHICHEVER IS GROUND COVER/BEDDING PLANT DETAIL INSTALL SHRUB SO THAT 1/8 OF ROOT BALL IS ABOVE FINISH GRADE. MULCH - SEE DETAIL WATER RETENTION RING FINISH GRADE COMPACT BACKFILL SCARIFY BED TO A MINIMUM DEPTH OF 6". PLANT HOLE WIDTH (X) TO BE TWICE THE ROOT BALL

> SIZE OR CONTAINER DIAMETER. SHRUB BED PLANTING DETAIL



PLAN VIEW

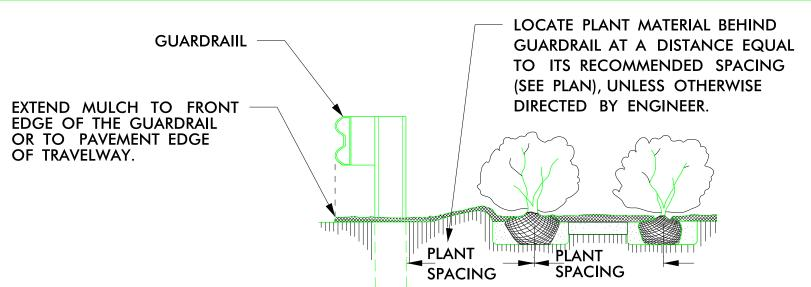
(TREES 6'-10') USE AS DIRECTED BY FIELD ENGINEER

STAKING DETAIL

PLAN VIEW **GUYING DETAIL** (TREES 10' OR LARGER)

USE AS DIRECTED BY FIELD ENGINEER

reu engineer :



GUARDRAIL MULCHING DETAIL

DO NOT ATTEMPT TO STRAIGHTEN A TREE THAT HAS BEEN PLANTED AT AN ANGLE WITH THE USE OF STAKING OR GUYING DIG TREE AND REPLANT TO UPRIGHT POSITION.

DO NOT PLACE MULCH WITHIN 2"

MULCH DETAIL

OF TRUNK OR STEM

SCHEDULE FOR PLANT HOLE SIZE:

PLANT HOLE WIDTH (X) TO BE TWICE THE ROOT BALL SIZE OR CONTAINER

SEE STANDARD SPECIFICATIONS FOR

APPLY FERTILIZER AT PLANTING TIME

IN THE FORM OF A SLOW RELEASE PELLET OR TABLET. APPLY AT RATE RECOMMENDED BY MANUFACTURER. BOTH RATE AND FORMULATION MUST BE APPROVED BY FIELD ENGINEER PRIOR

PLANT BED FUMIGATION AND HERBICIDAL

REMOVE WIRE BASKET AND FOLD BURLAP

BACK FROM TOP OF ROOT BALL BEFORE

ALL PRUNING TO FOLLOW STANDARD

SPECIFIED BY INTERNATIONAL SOCIETY

NOTES:

DIAMETER.

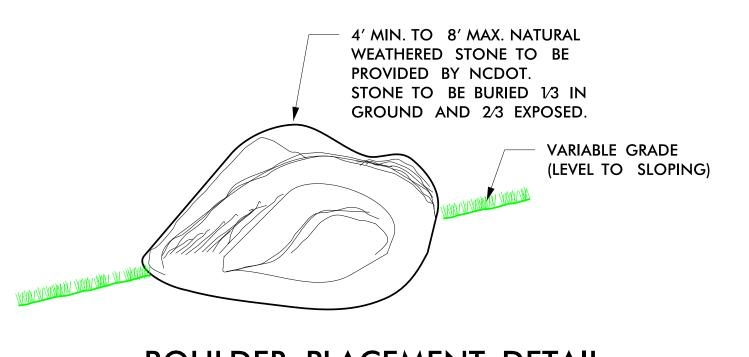
TREATMENT.

TO APPLICATION.

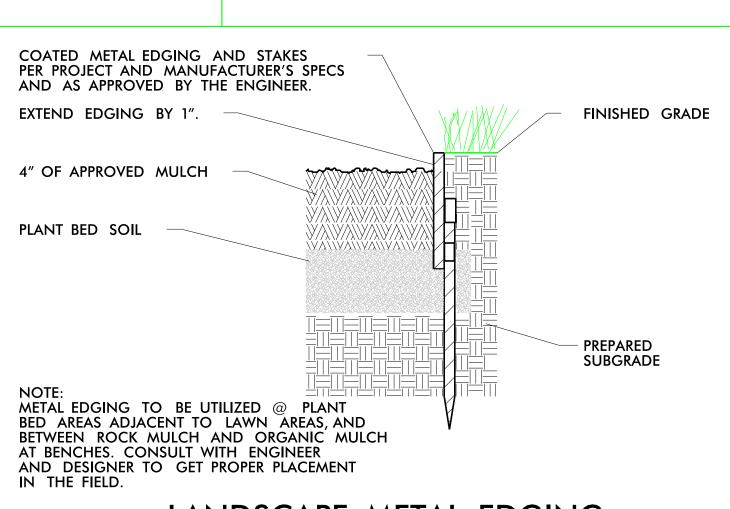
OF ARBORICULTURE.

BACKFILLING IS COMPLETE.

ARBORICULTURAL PRACTICES AS



BOULDER PLACEMENT DETAIL TYPICAL SCALE: NTS




LANDSCAPE METAL EDGING

11/8/2012

07 /11 /2013

checked by & date




LANDSCAPE DESIGN & DEVELOPMENT


1557 MAIL SERVICE CENTER, RALEIGH, NC 27699-1557 PH: 919-707-2920 FAX: 919-715-2554

http://www.ncdot.org/doh/operations/dp chief eng/roadside/

US 64 Washington County **Rest Area Renovation**

Landscape Planting Details





WBS#: **3701.1.01**